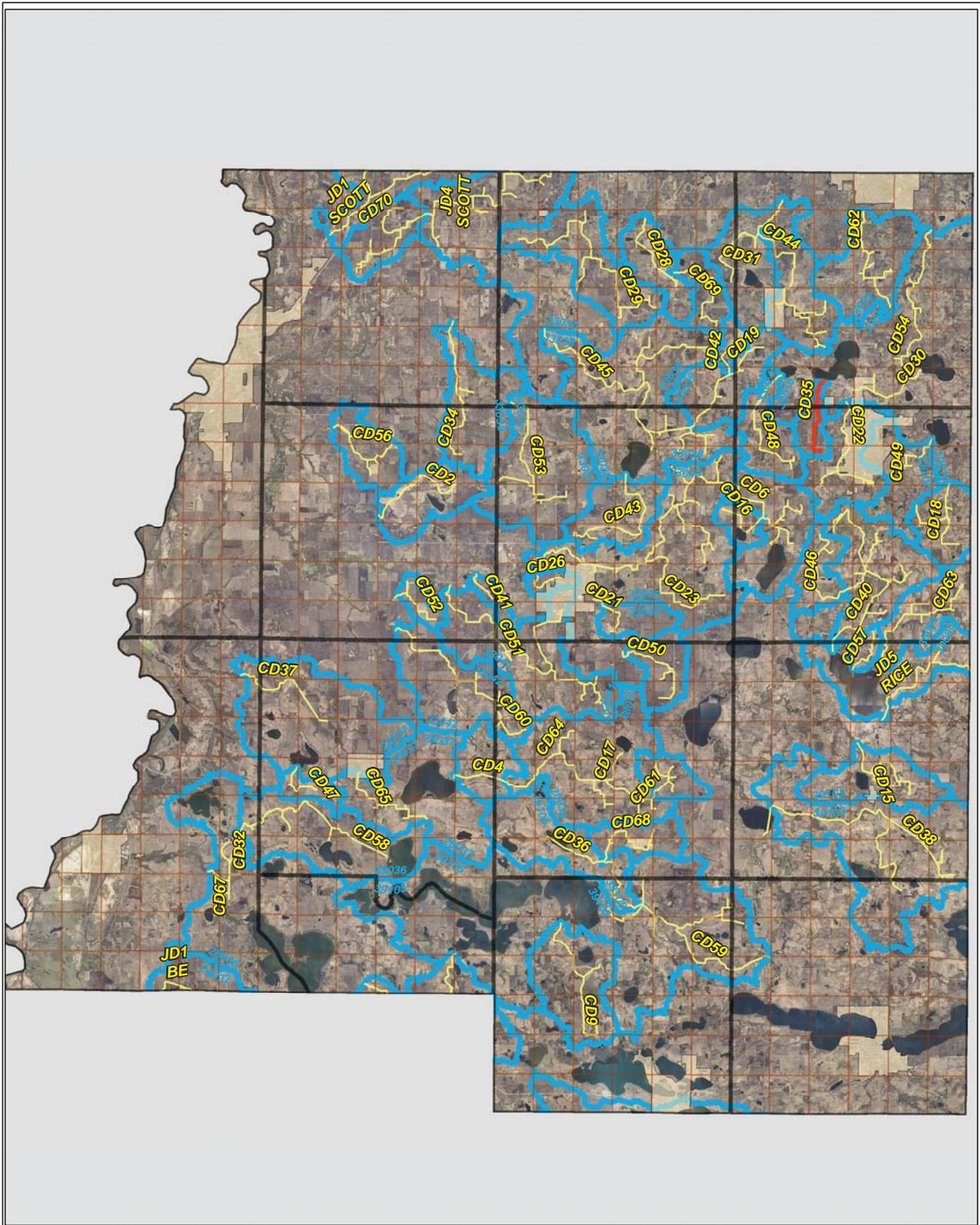
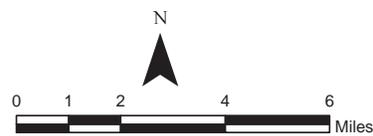


CD 35



Legend

- Sections
- Cities
- Ditches**
-
-
- Ditch Watershed



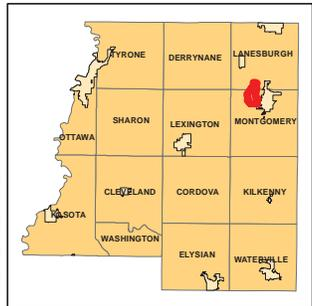
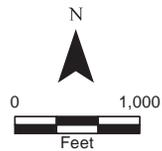
Ditch Watershed



Legend

- Sections
- Cities
- Ditches
- Ditch Watershed

Ditch ID: 33024CD35
Acres: 716.27




2006 Ditch Inventory



Legend

- Ditch Inventory
- Sections
- Cities
- Ditches
- Ditch Watershed

Ditch Name: CD35

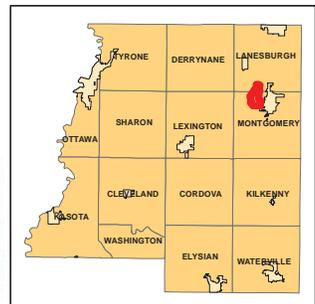
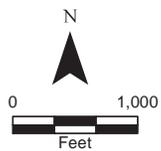


High Priority - Stream Power Index Sites



Ditch Name: CD35

Legend	
Mean SPI Rank	Combined Sediment and SPI Rank
Low	Low
Low/Moderate	Low/Moderate
Moderate	Moderate
High/Moderate	Moderate/High
High	High
	Ditches
	Sections
	Cities
	Ditch Watershed



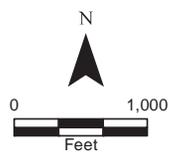
DNR Public Waters



Ditch Name: CD35

Legend

- DNR Public Lakes and Basins
- DNR Rivers and Streams
- Sections
- Cities
- Ditches
- Ditch Watershed

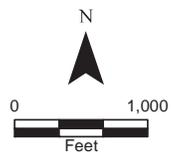


2015 Wetland Inventory

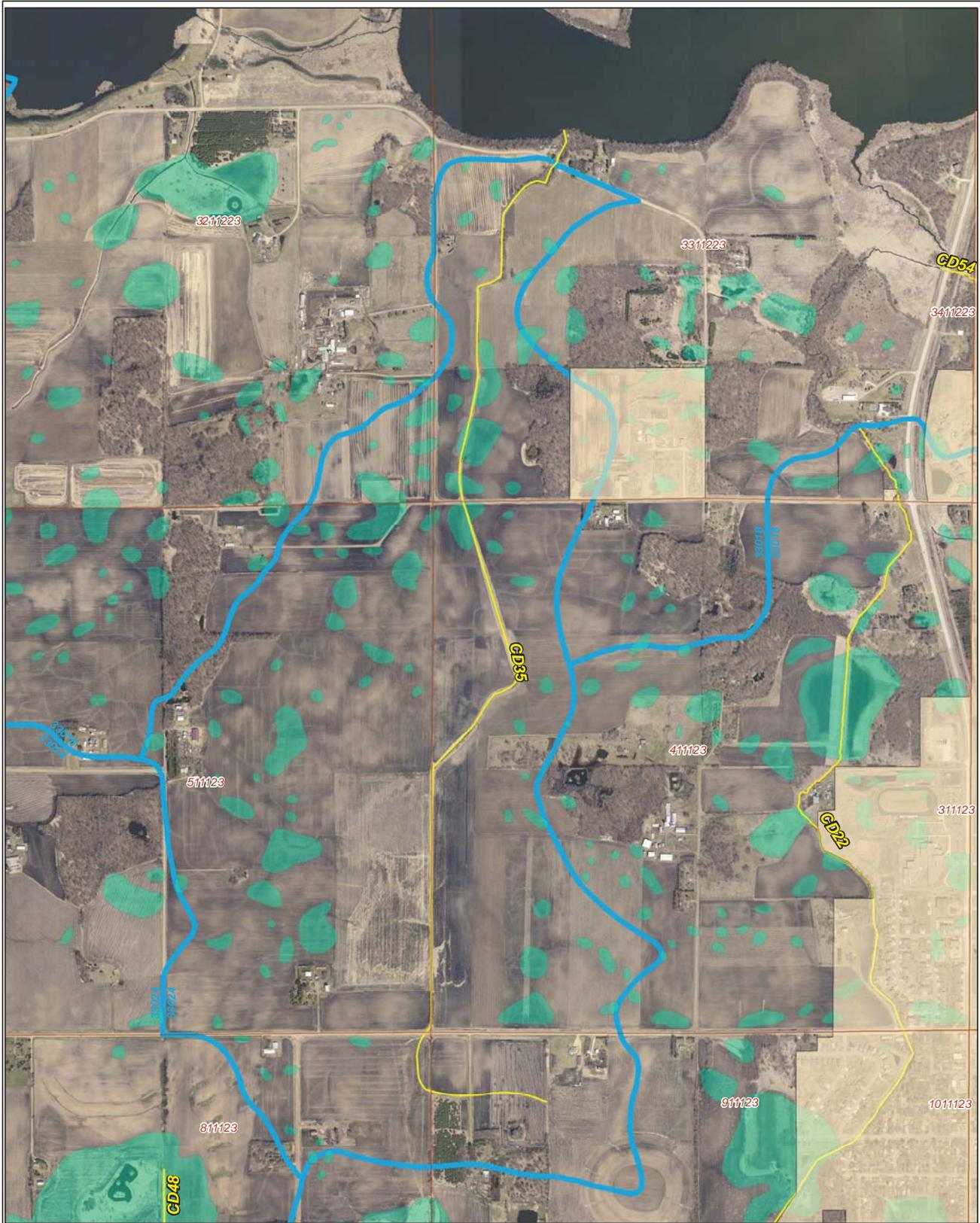


Ditch Name: CD35

Legend	
Wetland Type	
	Freshwater Emergent Wetland
	Freshwater Forested/Shrub Wetland
	Freshwater Pond
	Lake
	Riverine
	Sections
	Ditches
	Ditch Watershed



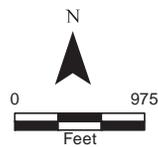
Restorable Wetlands



Ditch Name: CD35

Legend

- Retention Locations
- Sections
- Cities
- Ditches
- Ditch Watershed



Ditch Buffer



Legend

-  Ditches
-  Needs Buffer
-  Sections
-  Cities
-  Ditch Watershed

Ditch Name: CD35
Percent Buffered: 48.31%

