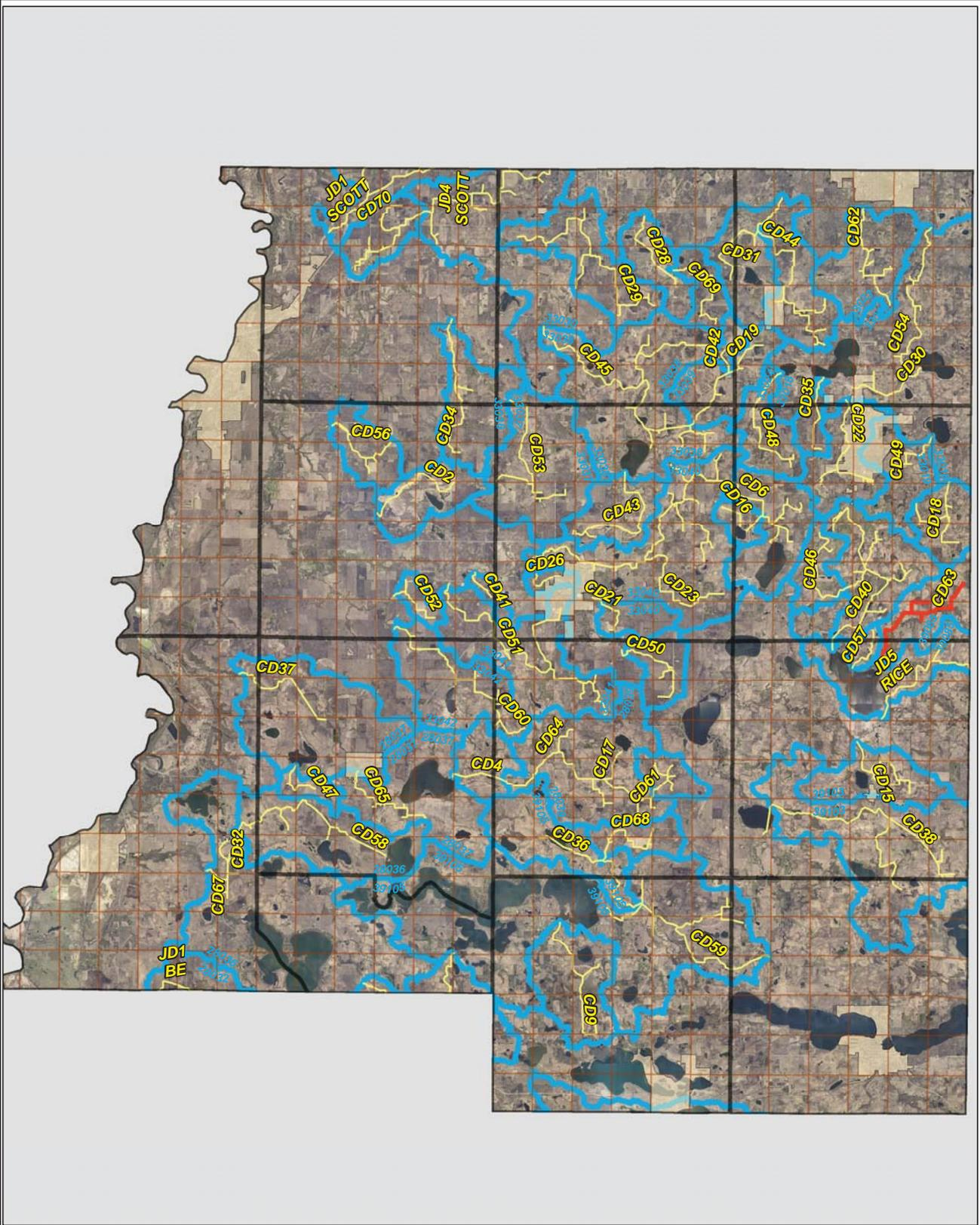


# CD 63

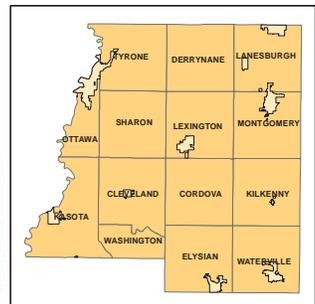


**Legend**

- Sections
- Cities
- Ditches**
- 
- 
- Ditch Watershed



N



# Ditch Watershed



**Legend**

-  Sections
-  Cities
-  Ditches
-  Ditch Watershed

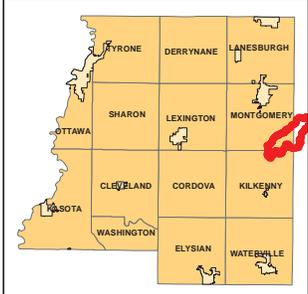
Ditch ID: 39085CD63  
Acres: 3839.45



N



0 1,000 2,000  
Feet

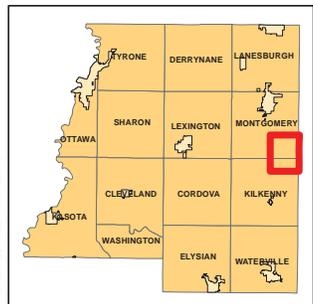

# 2006 Ditch Inventory



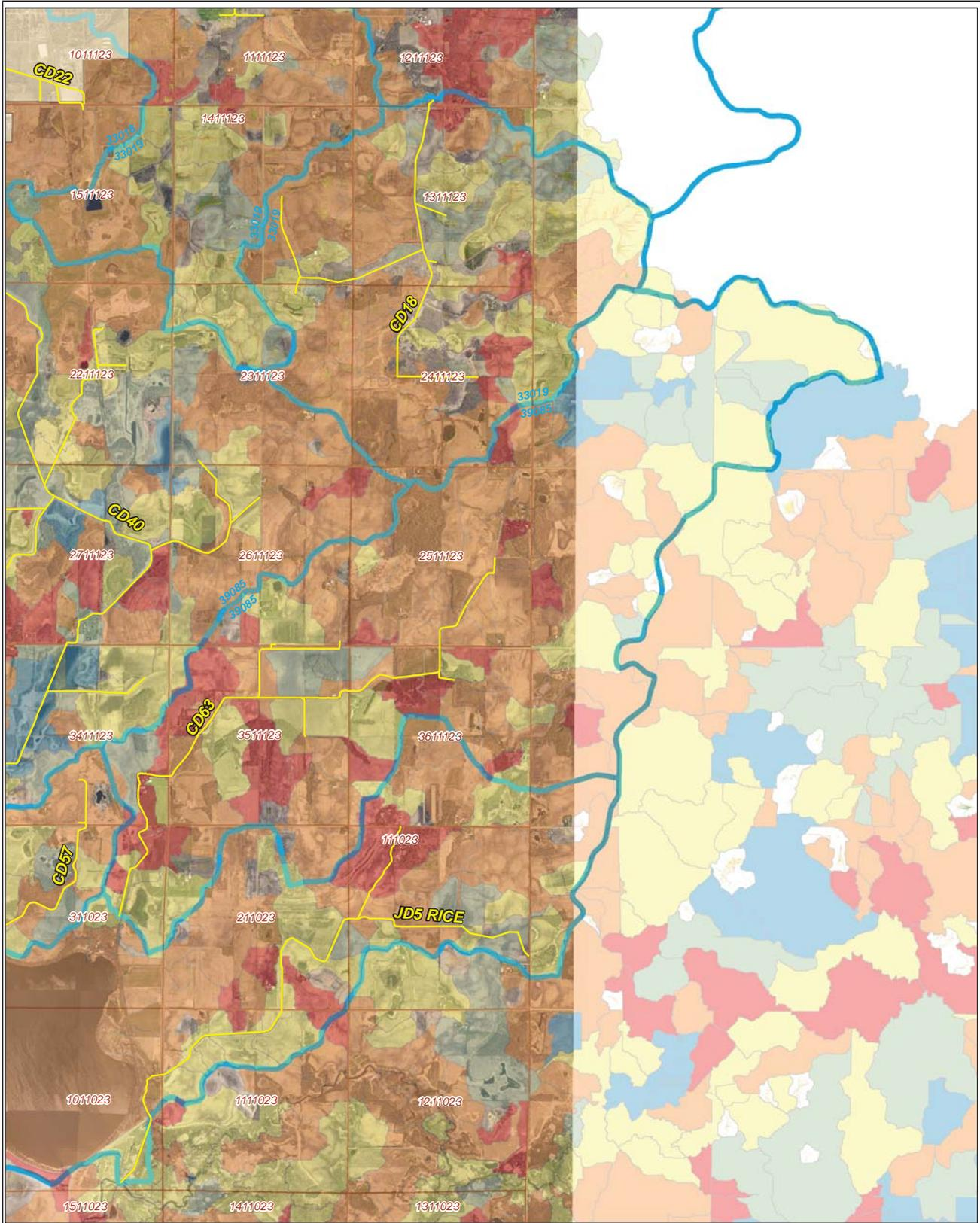
## Legend

- Ditch Inventory
- Sections
- Cities
- Ditches
- Ditch Watershed

Ditch Name: CD63

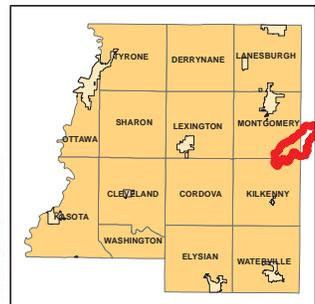
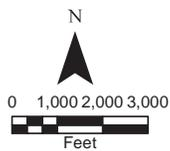


# High Priority - Stream Power Index Sites



Ditch Name: CD63

Legend	
<b>Mean SPI Rank</b>	<b>Combined Sediment and SPI Rank</b>
Low	Low
Low/Moderate	Low/Moderate
Moderate	Moderate
High/Moderate	Moderate/High
High	High
	<b>Ditches</b>
	Sections
	Cities
	Ditch Watershed



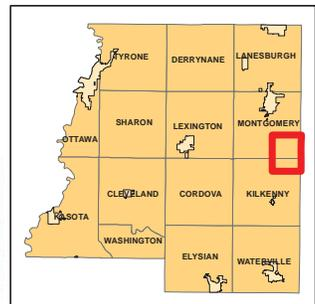

# DNR Public Waters



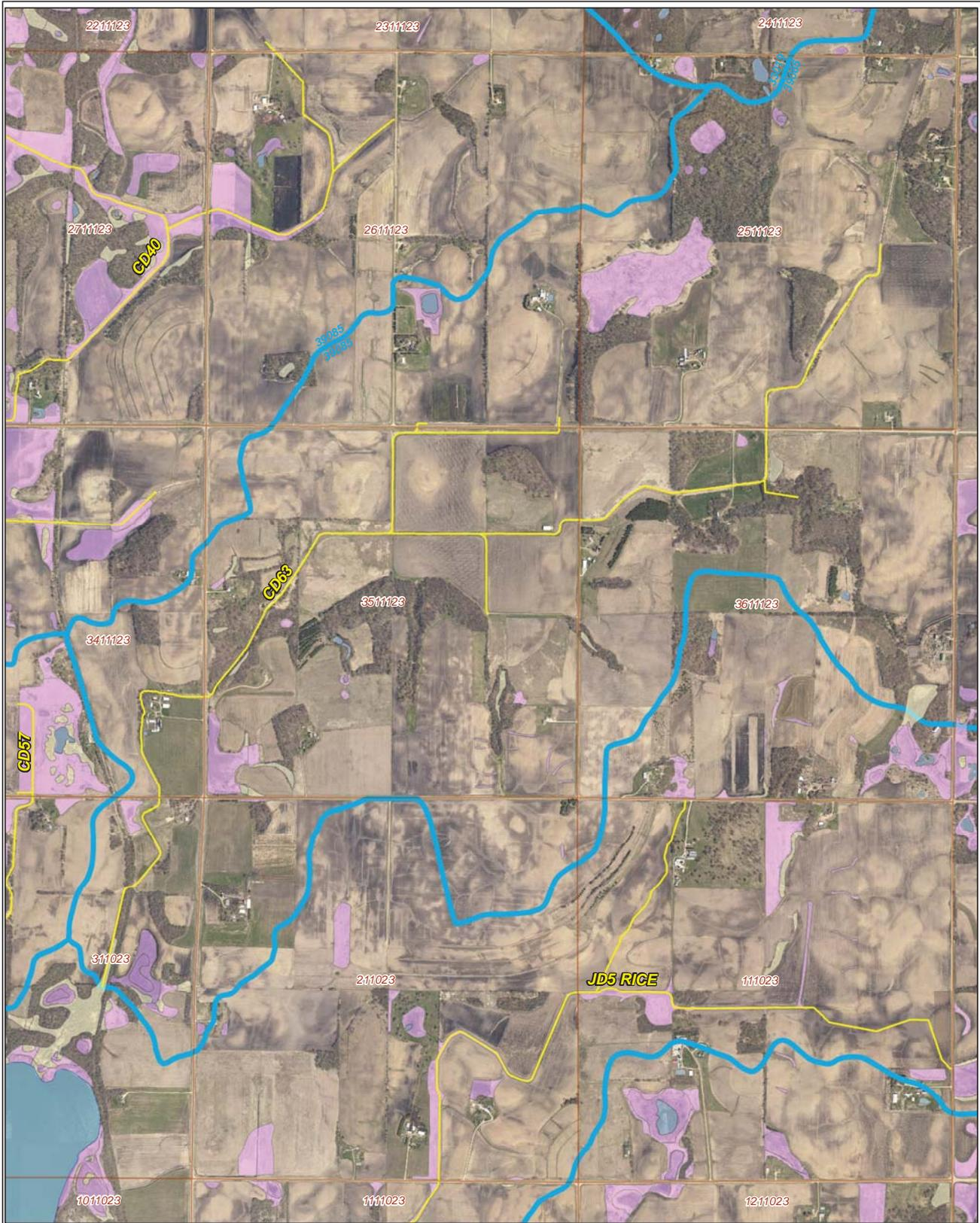
Ditch Name: CD63

## Legend

-  DNR Public Lakes and Basins
-  DNR Rivers and Streams
-  Sections
-  Cities
-  Ditches
-  Ditch Watershed

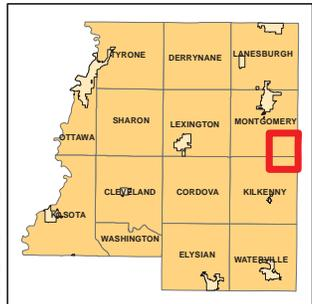



# 2015 Wetland Inventory

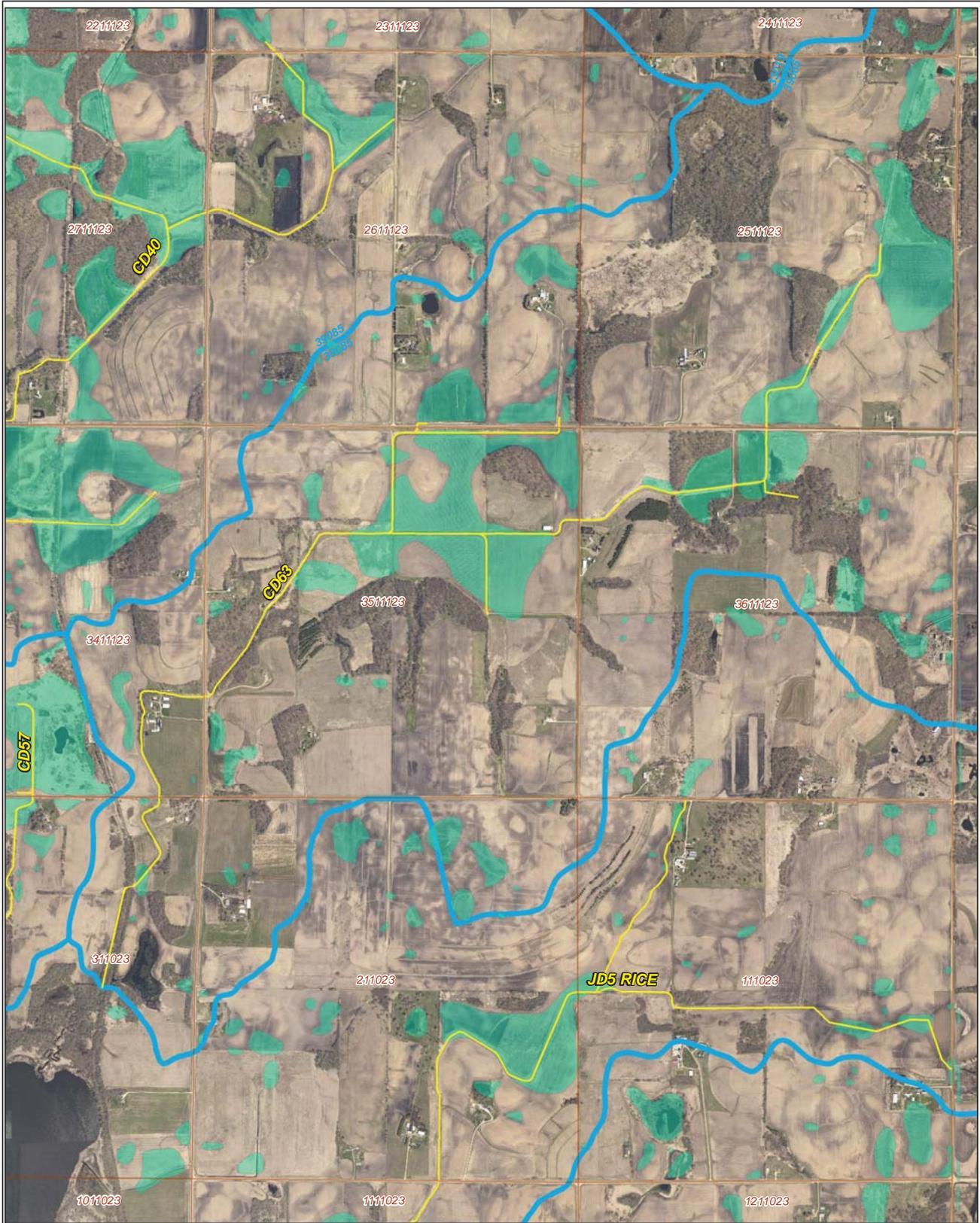


Ditch Name: CD63

Legend	
Wetland Type	
	Freshwater Emergent Wetland
	Freshwater Forested/Shrub Wetland
	Freshwater Pond
	Lake
	Riverine
	Sections
	Ditches
	Ditch Watershed



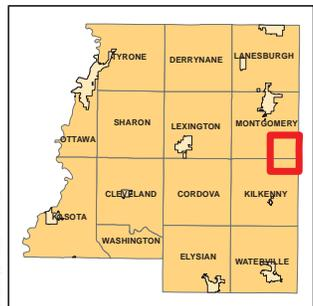
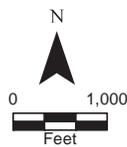
# Restorable Wetlands



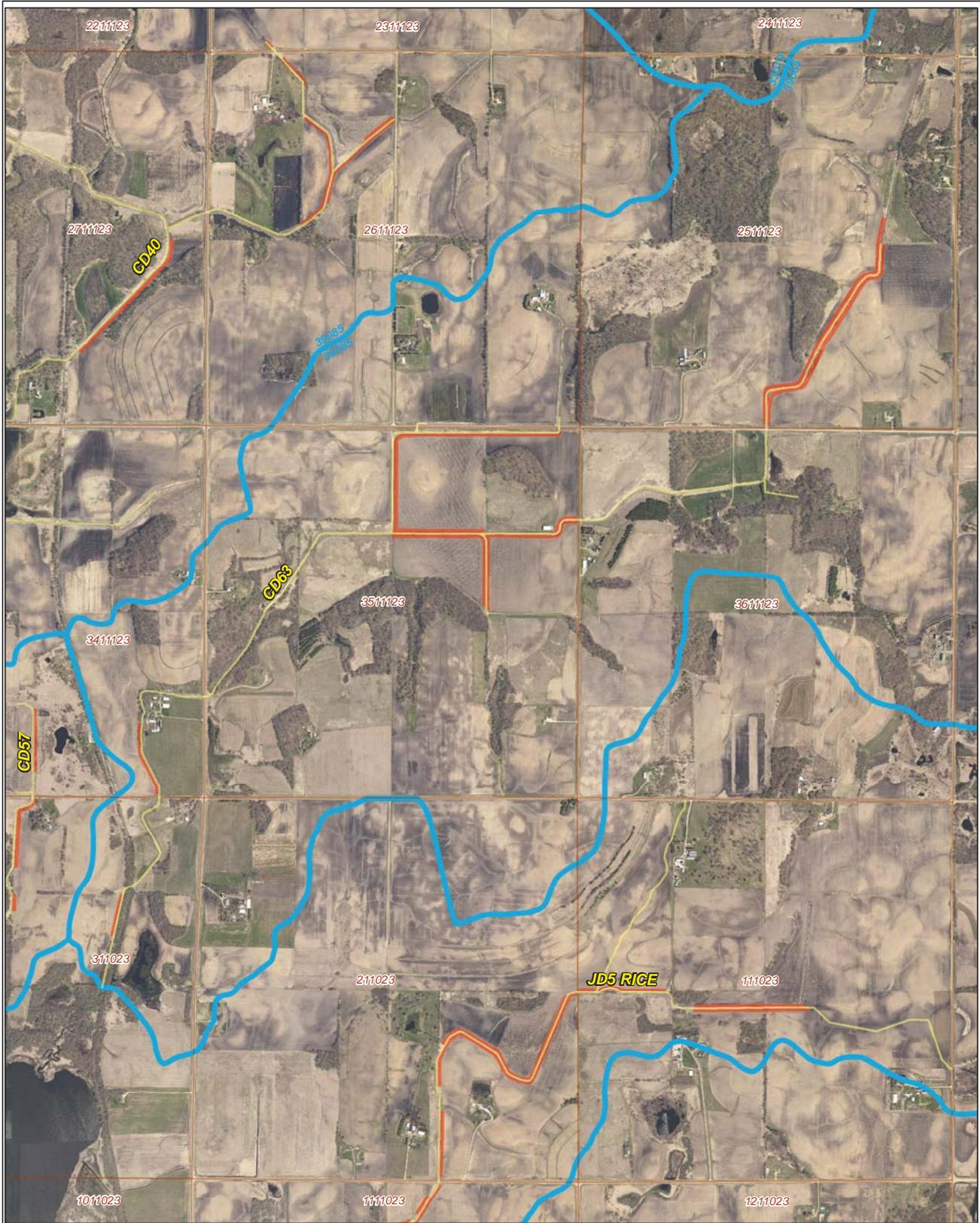
Ditch Name: CD63

## Legend

- Retention Locations
- Sections
- Cities
- Ditches
- Ditch Watershed



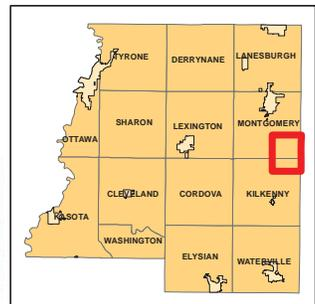

# Ditch Buffer



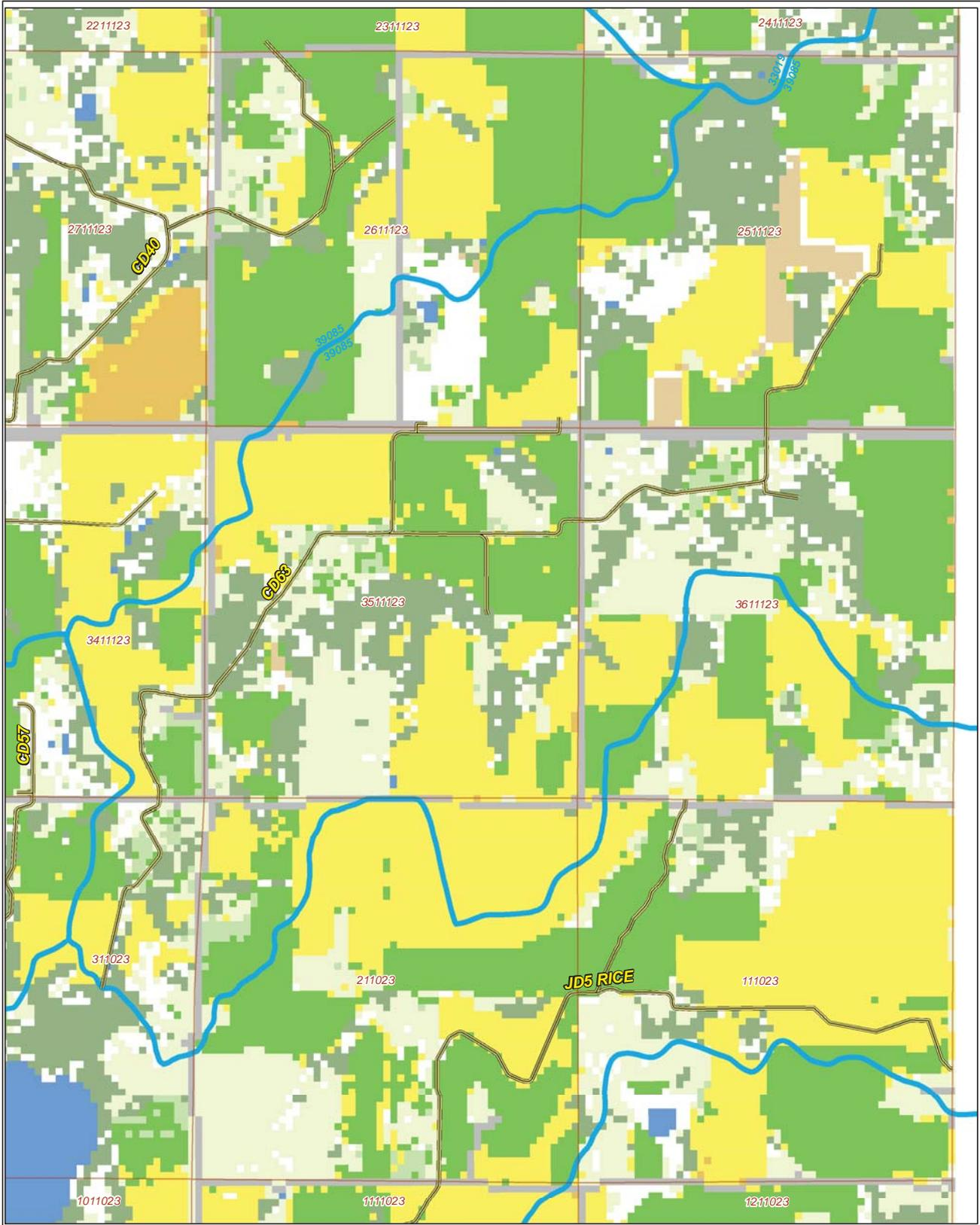
## Legend

-  Ditches
-  Needs Buffer
-  Sections
-  Cities
-  Ditch Watershed

Ditch Name: CD63  
Percent Buffered: 62.71%



# 2015 Crop Coverage



Ditch Name: CD63

Legend	
Coverage Type	
	Open Water
	Alfalfa
	Corn
	Forest
	Developed Area
	Grass/Pasture
	Other Hay/Non Alfalfa
	Peas
	Soybeans
	Spring Wheat
	Sweet Corn
	Sections
	Cities
	Ditches
	Ditch Watershed

