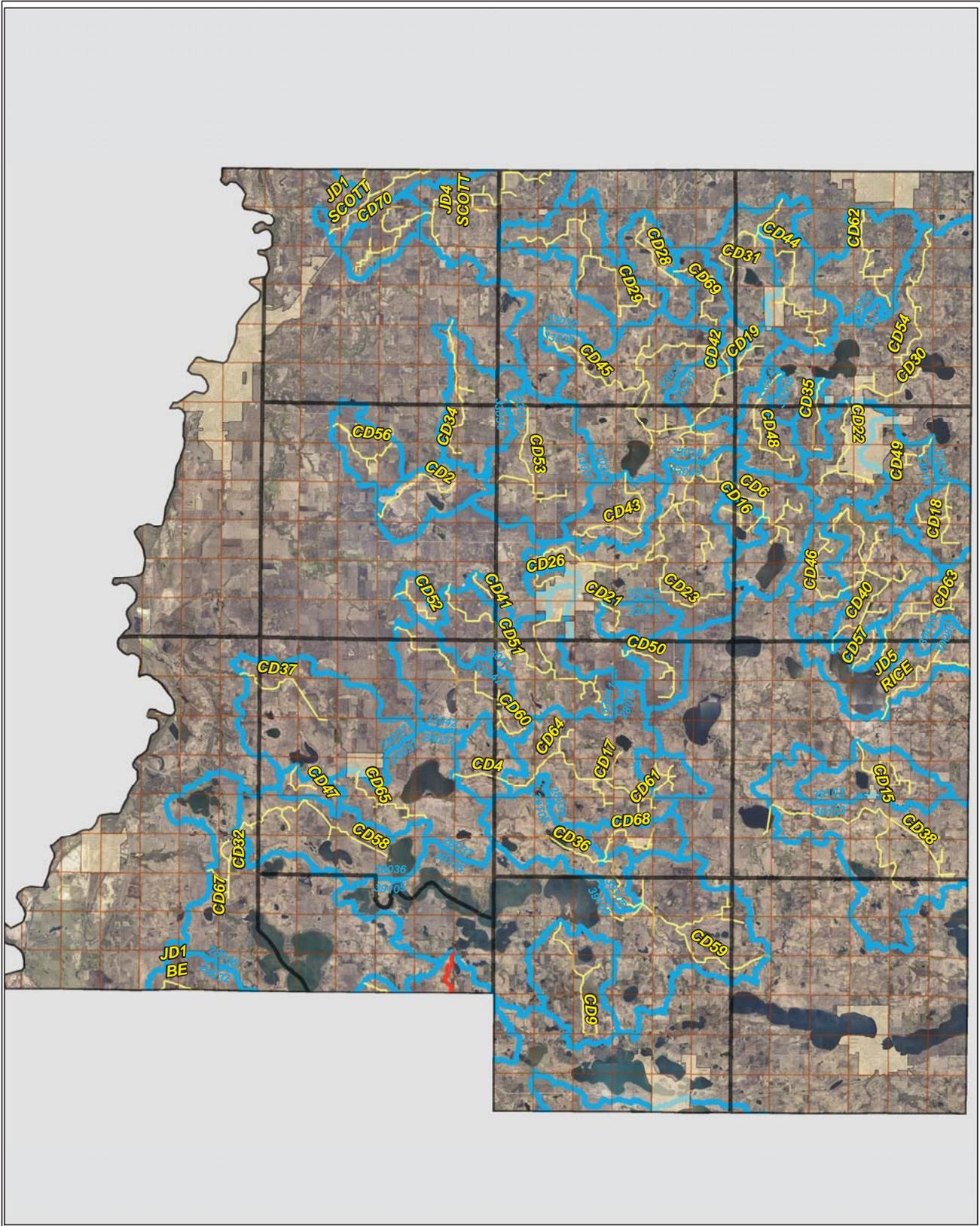


# JD 15 BE



**Legend**

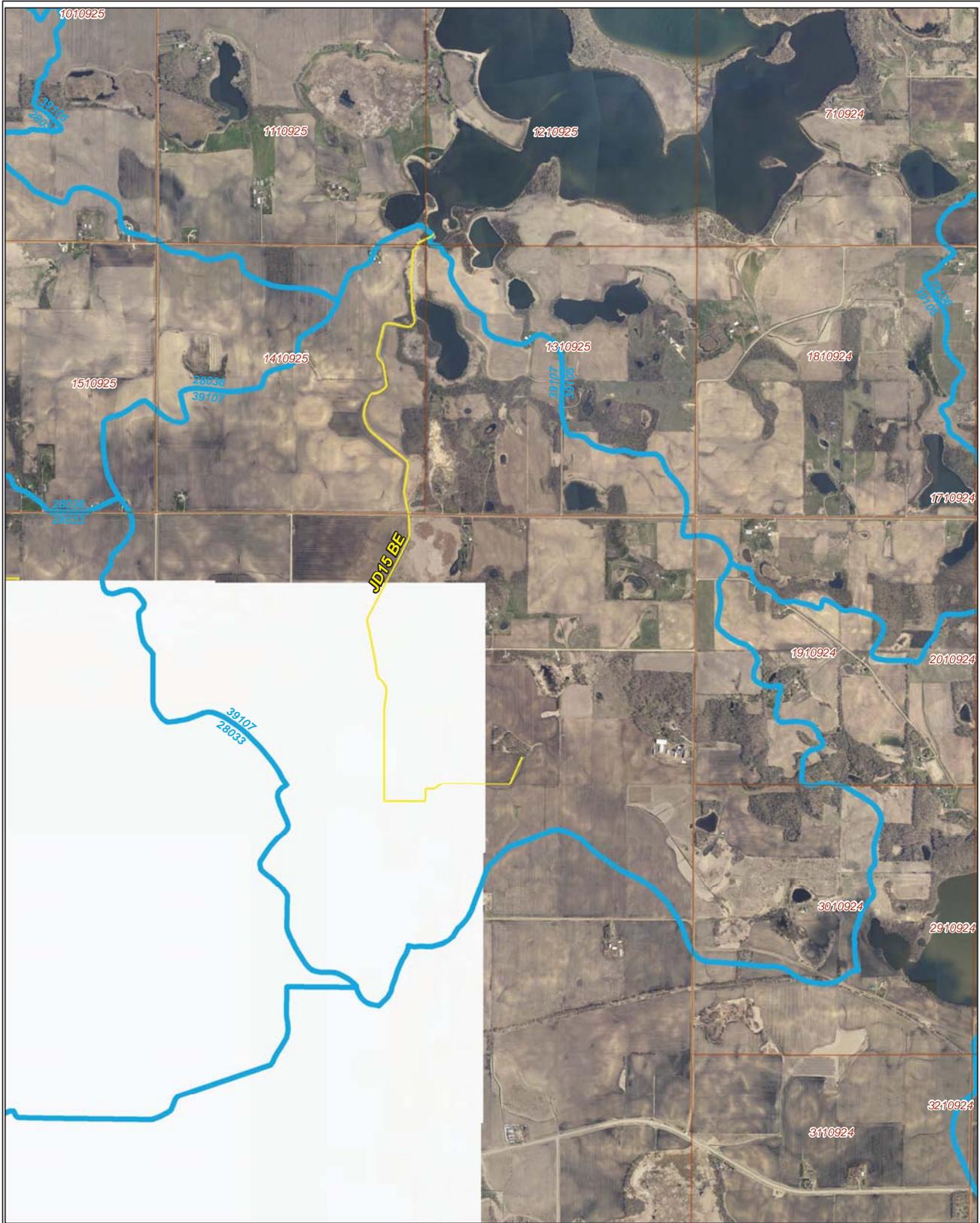
- Sections
- Cities
- Ditches**
- 
- 
- Ditch Watershed



N



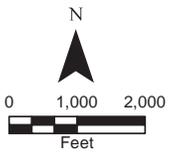
# Ditch Watershed



**Legend**

-  Sections
-  Cities
-  Ditches
-  Ditch Watershed

Ditch ID: 39107JD15  
 Acres: 2903.12



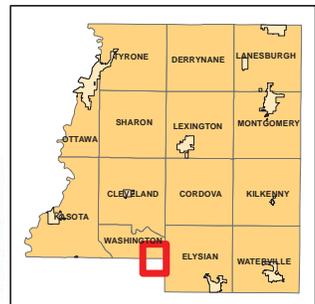
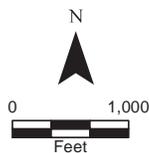
# 2006 Ditch Inventory



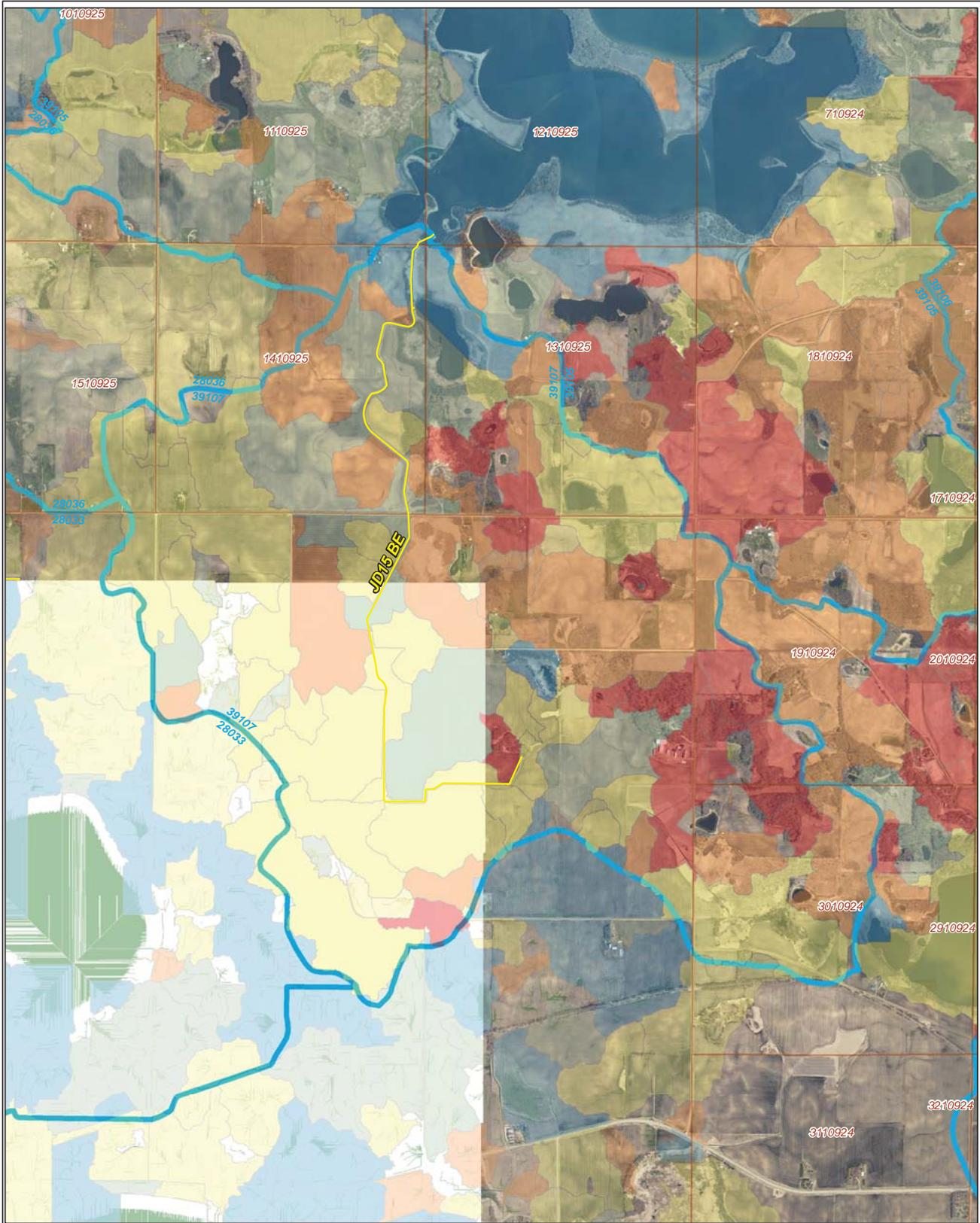
## Legend

- Ditch Inventory
- Sections
- Cities
- Ditches
- Ditch Watershed

Ditch Name: JD15 BE

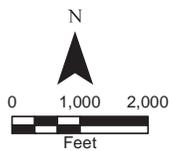


# High Priority - Stream Power Index Sites



Ditch Name: JD15

Legend		
<b>Mean SPI Rank</b>	<b>Combined Sediment and SPI Rank</b>	Ditches
Low	Low	Sections
Low/Moderate	Low/Moderate	Cities
Moderate	Moderate	Ditch Watershed
High/Moderate	Moderate/High	
High	High	



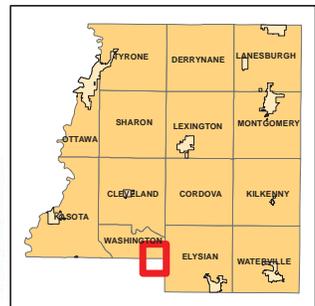
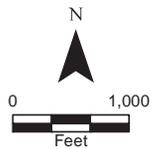
# DNR Public Waters



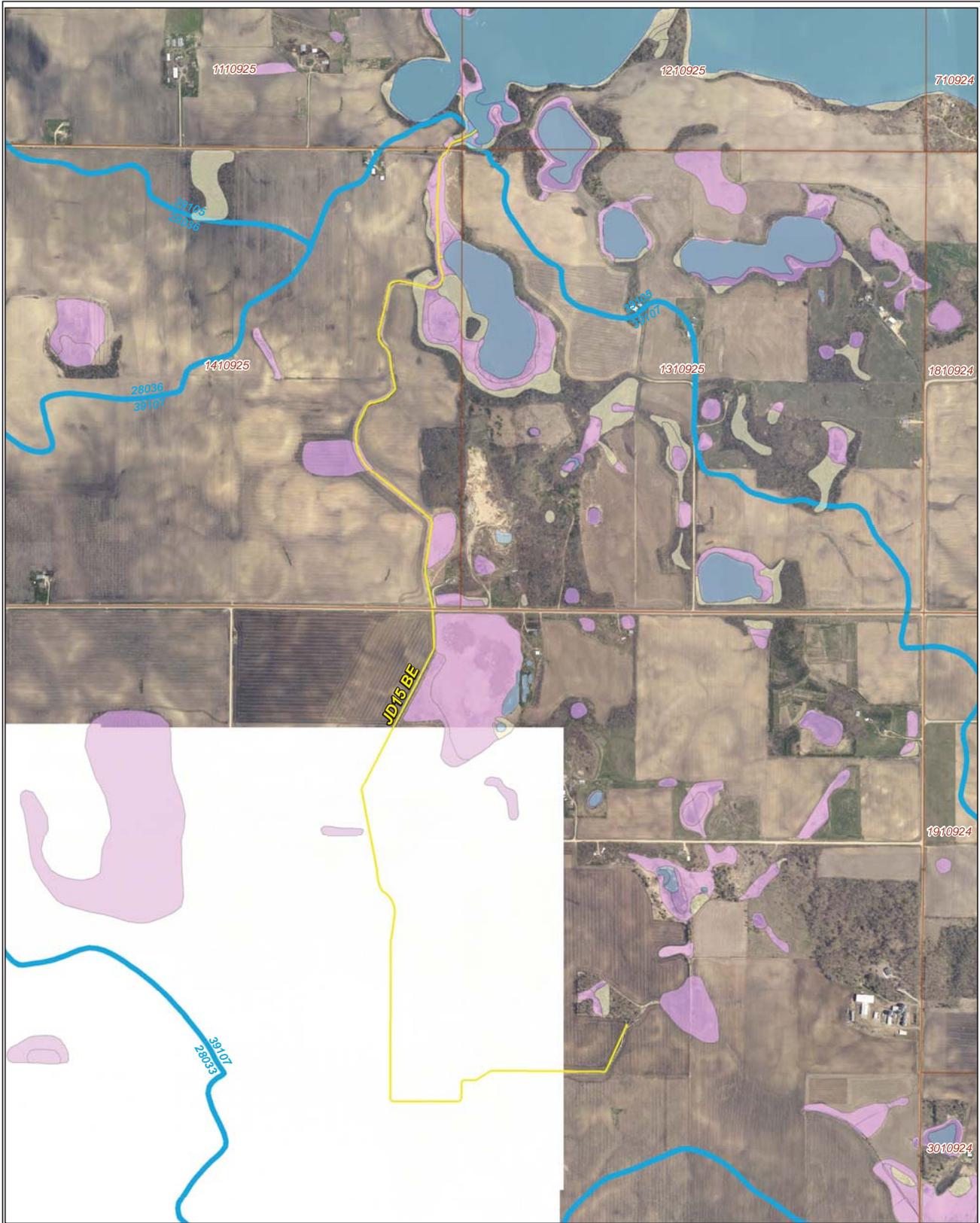
Ditch Name: JD15 BE

**Legend**

-  DNR Public Lakes and Basins
-  DNR Rivers and Streams
-  Sections
-  Cities
-  Ditches
-  Ditch Watershed

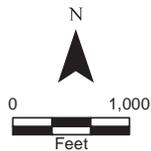


# 2015 Wetland Inventory

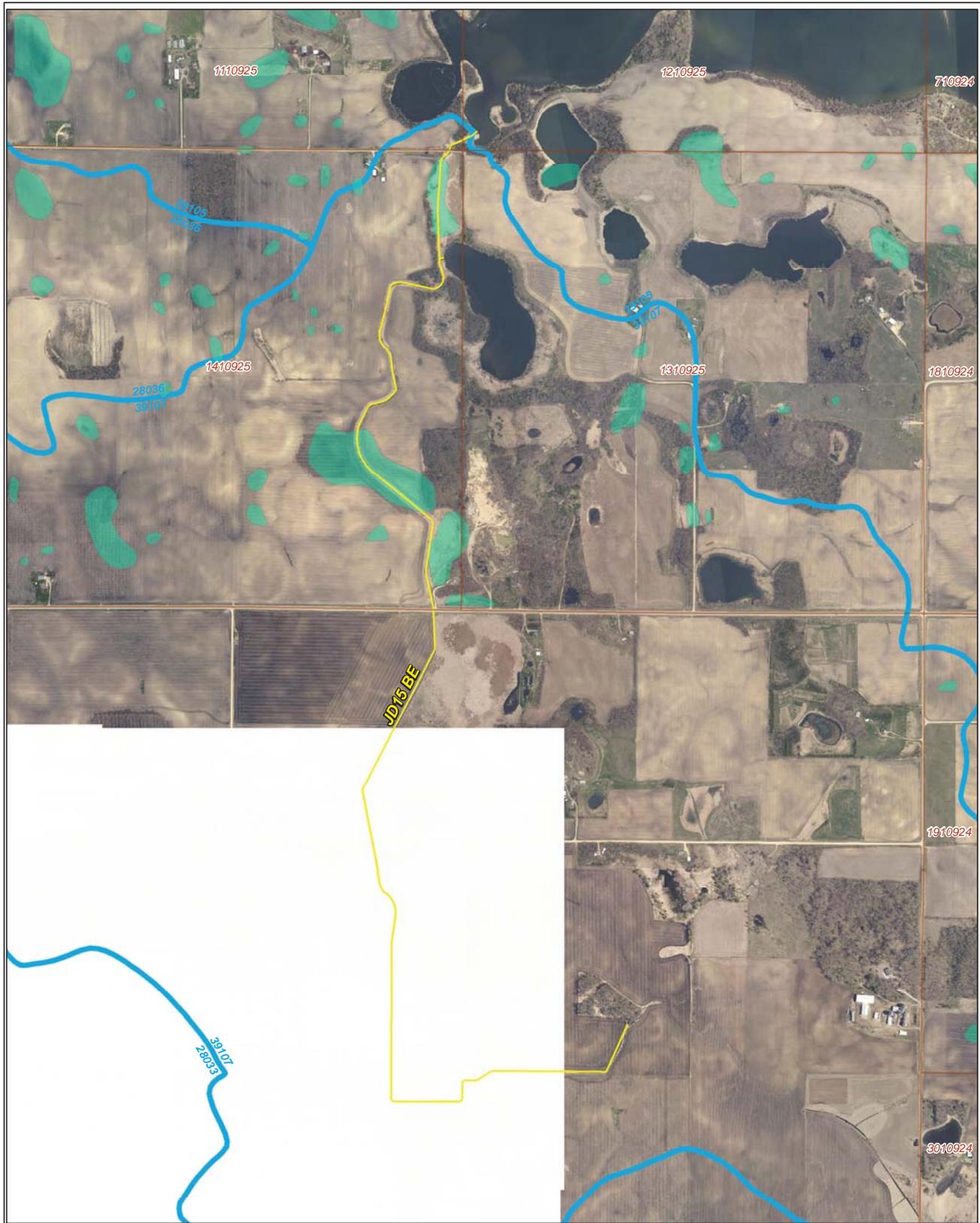


Ditch Name: JD15 BE

Legend	
Wetland Type	
	Freshwater Emergent Wetland
	Freshwater Forested/Shrub Wetland
	Freshwater Pond
	Lake
	Riverine
	Sections
	Ditches
	Ditch Watershed



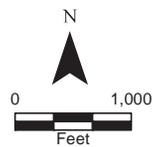
# Restorable Wetlands



Ditch Name: JD15 BE

## Legend

- Retention Locations
- Sections
- Cities
- Ditches
- Ditch Watershed



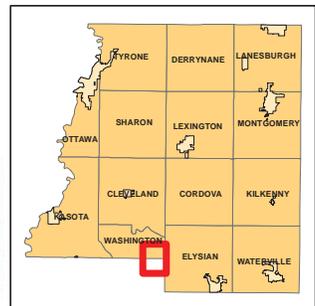
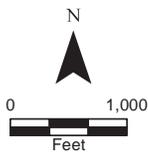
# Ditch Buffer



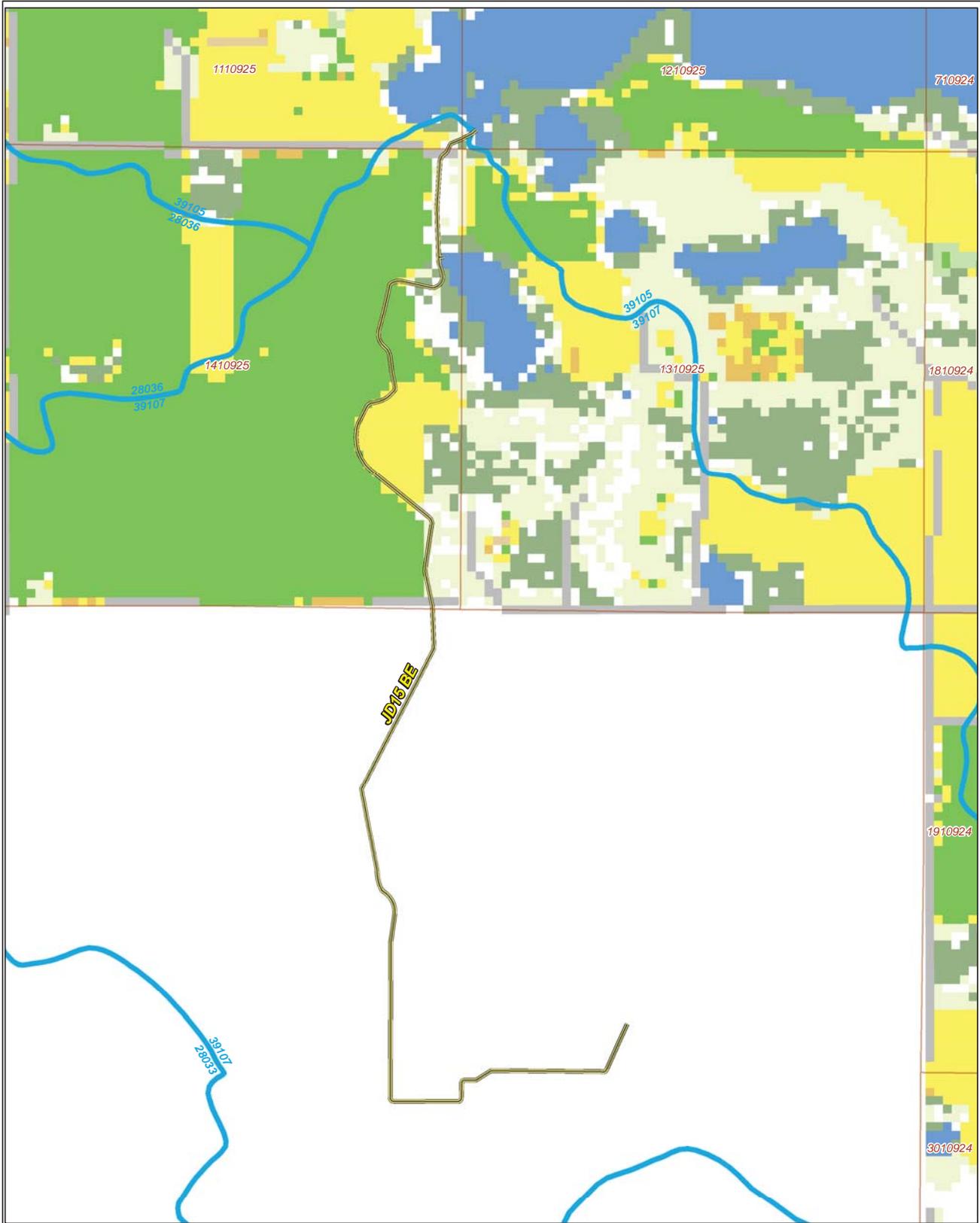
## Legend

-  Ditches
-  Needs Buffer
-  Sections
-  Cities
-  Ditch Watershed

Ditch Name: JD15 BE  
Percent Buffered: %



# 2015 Crop Coverage



Ditch Name: JD15 BE

Legend		
Coverage Type		
Alfalfa	Open Water	Sections
Corn	Other Hay/Non Alfalfa	Cities
Forest	Peas	Ditches
Developed Area	Soybeans	Ditch Watershed
Grass/Pasture	Spring Wheat	
	Sweet Corn	

